




Author: U320933 Scale @ A3: 1:15,000

Date: 30/07/2020

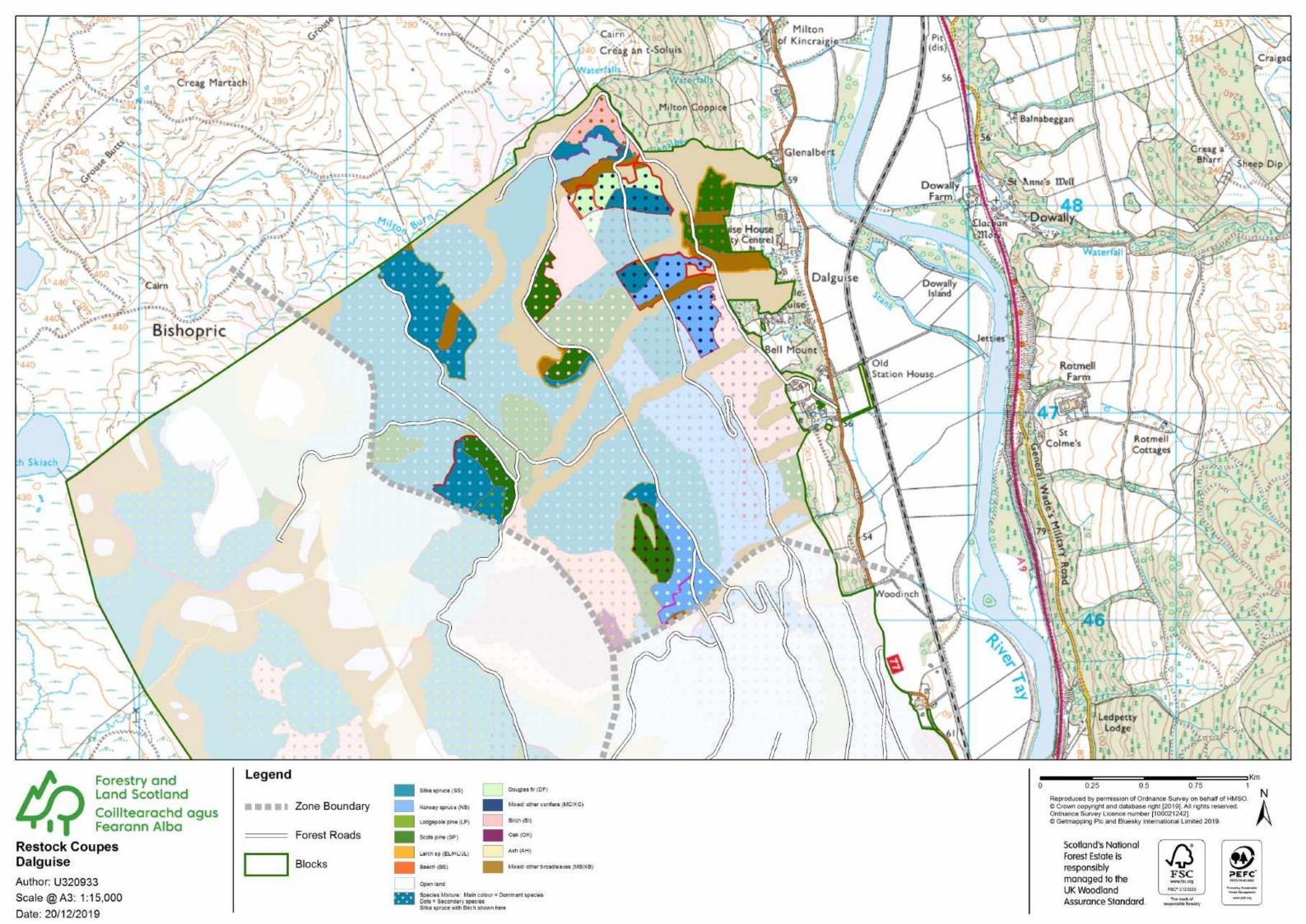


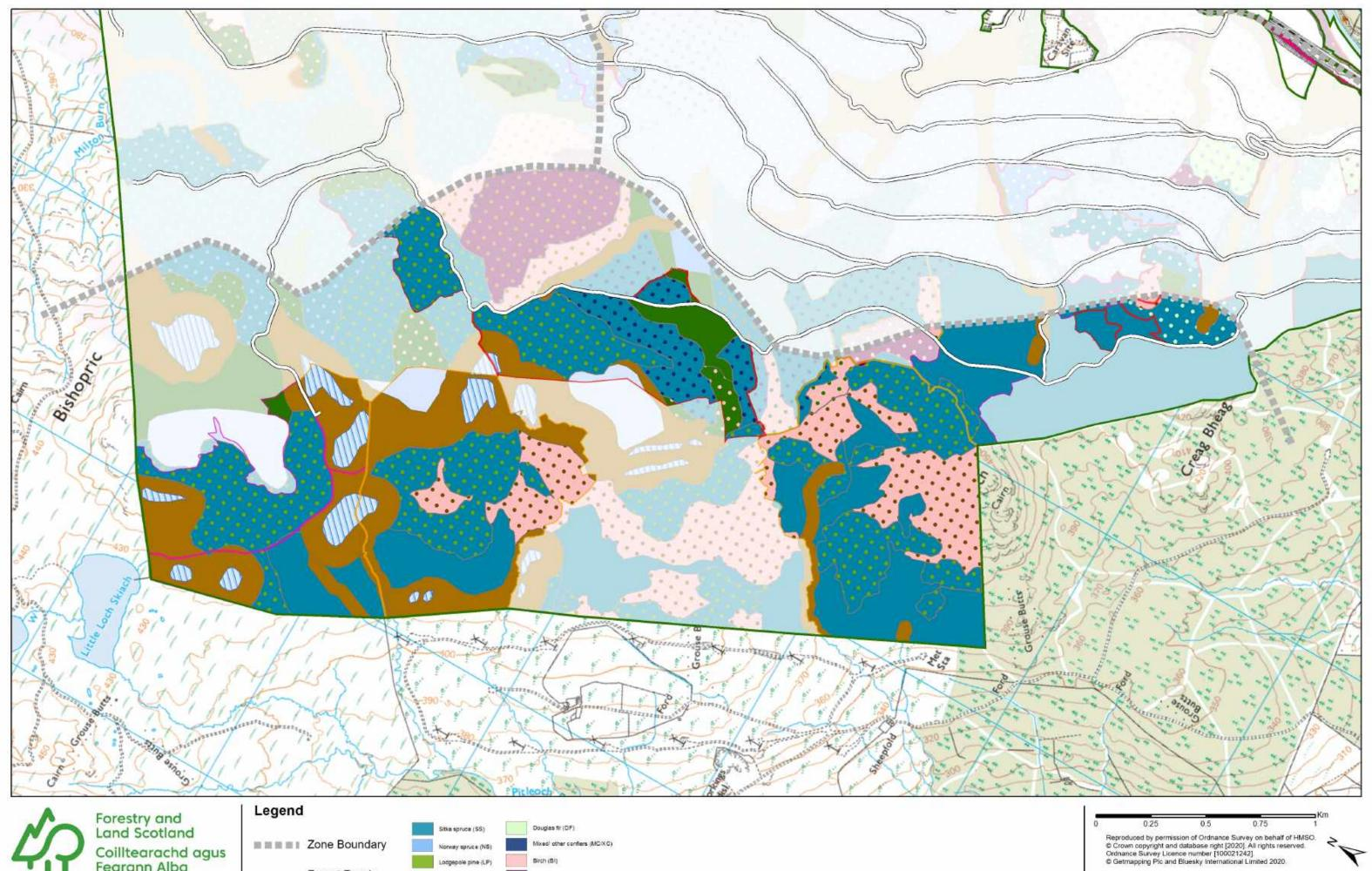
Reproduced by permission of Ordnance Survey on behalf of HMSO.
© Crown copyright and database right [2020]. All rights reserved.
Ordnance Survey Licence number [100021242].
© Getmapping Pic and Bluesky International Limited 2020.

Scotland's National Forest Estate is responsibly managed to the **UK Woodland** Assurance Standard.












Author: U320933 Scale @ A3: 1:15,000 Date: 30/07/2020



Scotland's National Forest Estate is responsibly managed to the **UK Woodland** Assurance Standard.



