Map 2a Analysis- Collaig

Author: Jeni West

Scale @ A3: 1:20,000

Date: 20/02/2020

Legend

Public Water Catchment Areas (Scot.)

Borehole

Public Water Catchment Area

Water Supply Points

Water Supply Points

Core Paths (Scot.)

Core Paths (Scot.)

Heritage

Heritage

a. ^a

.. ...

Conservation Sites

Ancient Wee

Conservation Sites

Ancient Woodland Inventory (Scot.)

1111

Ancient (of seminatural origin)



Long-Established (of plantation origin)



Other (on Roy map)

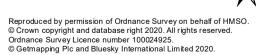
Forest Roads

Forest Roads



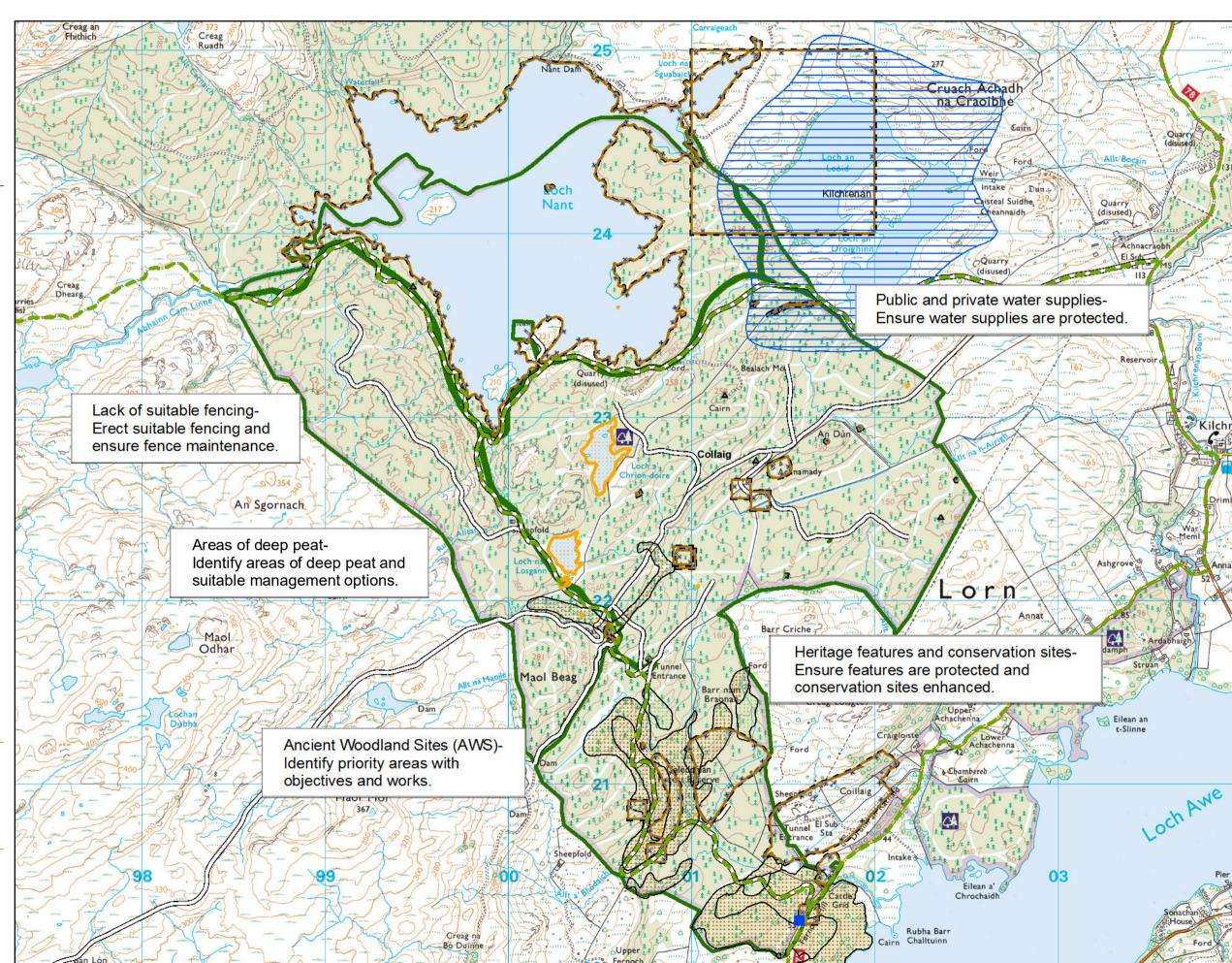
Blocks











Map 2b Analysis- Inverinan

Author: Jeni West

Scale @ A3: 1:25,000

Date: 04/03/2020

Legend

River Waterbodies (Scot.)

Overall status -Good

Overall status -Bad

Overall status -Poo

Overall status -Maximum ecological

Overall status -Good

potential

Overall status -Moderate ecologica

Overall status -Poor ecological potential Overall status -Bad





Conservation Sites

Water Supply Points

Water Supply Points

Core Paths (Scot.)

Core Paths (Scot.)

Ancient Woodland Inventory

Ancient (of semi-

Long-Established (of plantation origin)

Other (on Roy map)

Forest Roads

Forest Roads


Blocks

Blocks

ecological potential

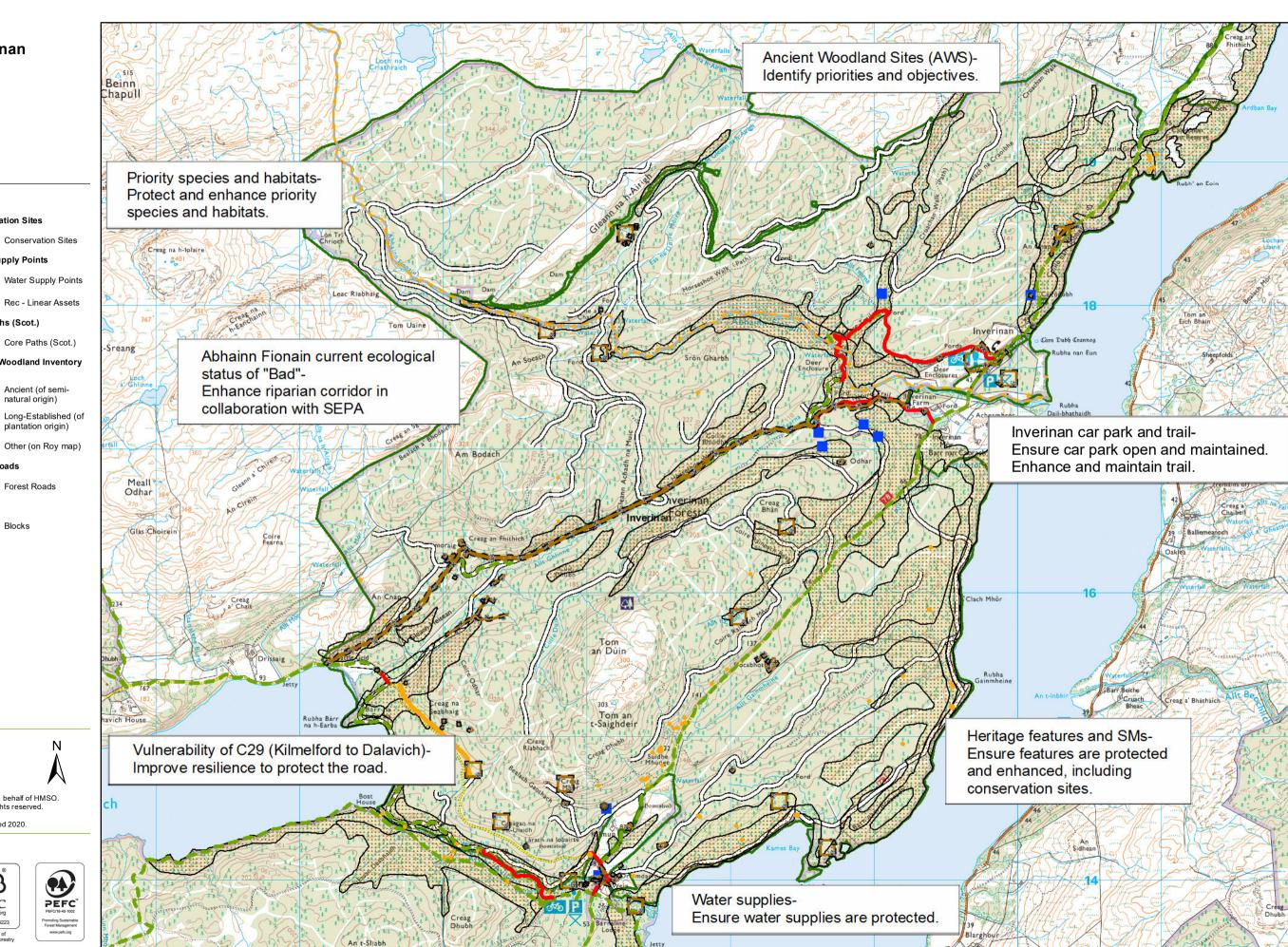












Map 2c Analysis-Loch Avich

Author: Jeni West

Scale @ A3: 1:25,000

Date: 04/03/2020

Legend

Areas of Great Landscape Value (Scot.)

Areas of Great

Landscape Value

Public Water Catchment Areas (Scot.)

Borehole Catchment Area

River Waterbodies (Scot.)

Overall status -High

Overall status -Good

Overall status -

Overall status -Poor

Overall status -Bad

Overall status -

Maximum ecological

Overall status -Good ecological potential

Overall status -Moderate ecological

Overall status -Poor

ecological potential

Overall status -Bad ecological potential

Scheduled Monuments



Heritage

Conservation Sites

Conservation Sites

Water Supply Points

Water Supply Points

Visitor Zones (Scot.)

Interactive zone -Buffer around trail

Welcome zone - Key

arrival or destination

Core Paths (Scot.)

Ancient (of seminatural origin)

Long-Established (of

Other (on Roy map)

Forest Roads

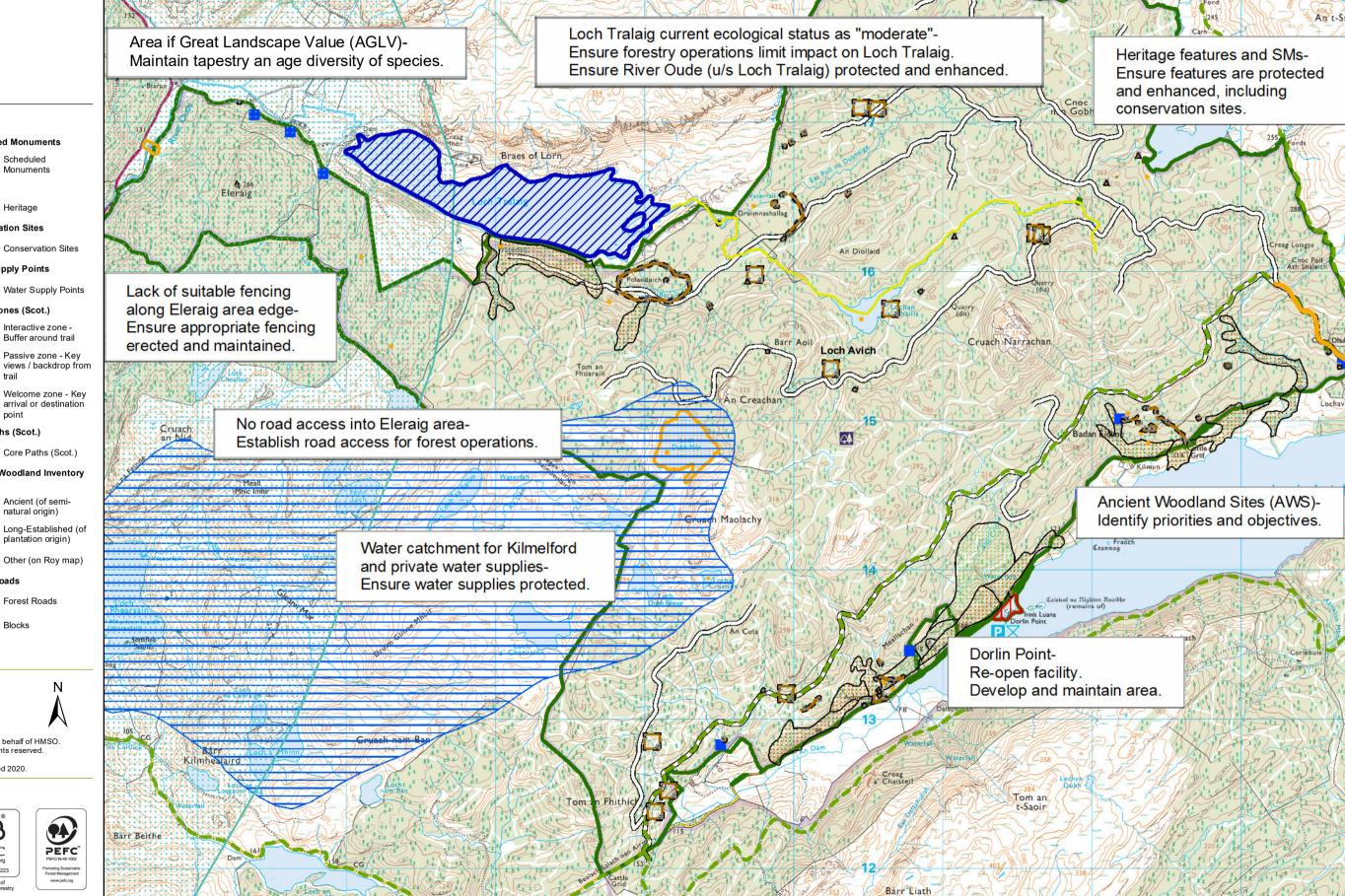
Blocks

Reproduced by permission of Ordnance Survey on behalf of HMSO. © Crown copyright and database right 2020. All rights reserved. Ordnance Survey Licence number 100024925.

© Getmapping Plc and Bluesky International Limited 2020.







Map 2d Analysis- Inverliever

Author: Jeni West

Scale @ A3: 1:40,000

Date: 04/03/2020

Legend

Sites of Special
Scientific Interest

Public Water Catchment Areas (Scot.)

Borehole

Public Water
Catchment A

Scheduled Monuments

Scheduled Monuments

Heritage

Heritage

Conservation Sites

Conservation Sites

Water Supply Points

Water Supply Points

Rec - Linear Assets

Core Paths (Scot.)

Core Paths (Scot.)

Ancient Woodland Inventory (Scot.)

Ancient (of seminatural origin)

Long-Established (of plantation origin)

Other (on Roy map)

Blocks

Bloc



Reproduced by permission of Ordnance Survey on behalf of HMSO.
© Crown copyright and database right 2020. All rights reserved.
Ordnance Survey Licence number 100024925.
© Getmapping Plc and Bluesky International Limited 2020.





