Map 3a Concept- Collaig

Author: Jeni West

Scale @ A3: 1:20,000

Date: 20/02/2020

Legend

Public Water Catchment Areas (Scot.)

Borehole

Public Water Catchment Area

Water Supply Points

Water Supply Points

Core Paths (Scot.)

Core Paths (Scot.)

Heritage

Heritage

Conservation Sites

Ancient Woodland Inventory (Scot.)

Conservation Sites

Ancient (of seminatural origin)

Long-Established (of plantation origin)

Other (on Roy map)

Forest Roads

Forest Roads

Blocks





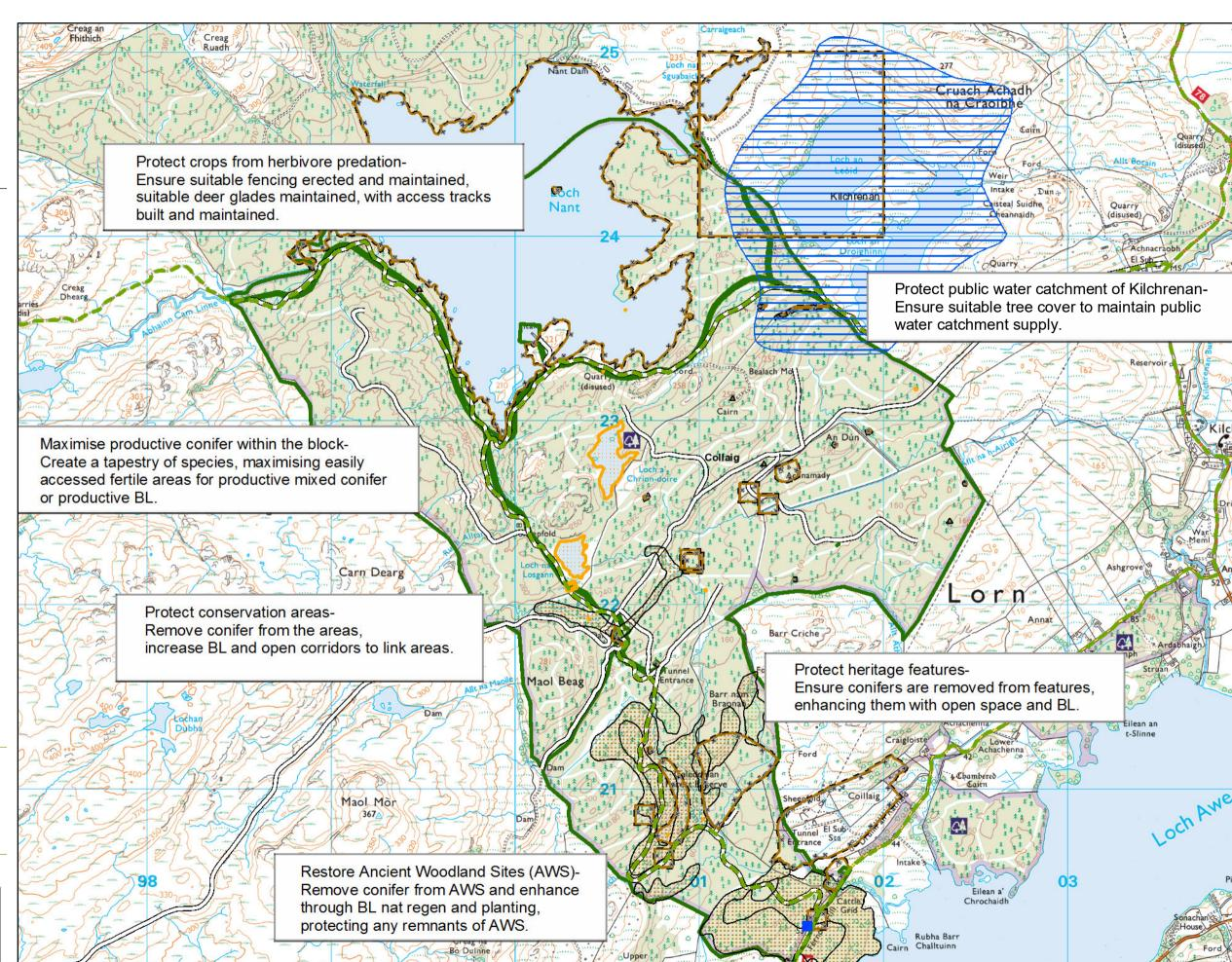
Reproduced by permission of Ordnance Survey on behalf of HMSO. © Crown copyright and database right 2020. All rights reserved. Ordnance Survey Licence number 100024925.

© Getmapping Plc and Bluesky International Limited 2020.

Scotland's national forests and land are responsibly managed to the **UK Woodland** Assurance Standard.









Map 3b Concept-Inverinan

Author: Jeni West

Scale @ A3: 1:25,000

Date: 04/03/2020

Legend

Overall status -Good

Overall status -

Overall status -Poo

Overall status -Bad Overall status -

potential

Maximum ecologica

Overall status -

Moderate ecological

Overall status -Poor ecological potential Overall status -Bad

ecological potential

Heritage

Conservation Sites

Conservation Sites

Water Supply Points

Water Supply Points

Core Paths (Scot.)

Core Paths (Scot.)

Ancient Woodland Inventory

Ancient (of semi-

Long-Established (of


plantation origin)

Other (on Roy map)

Blocks





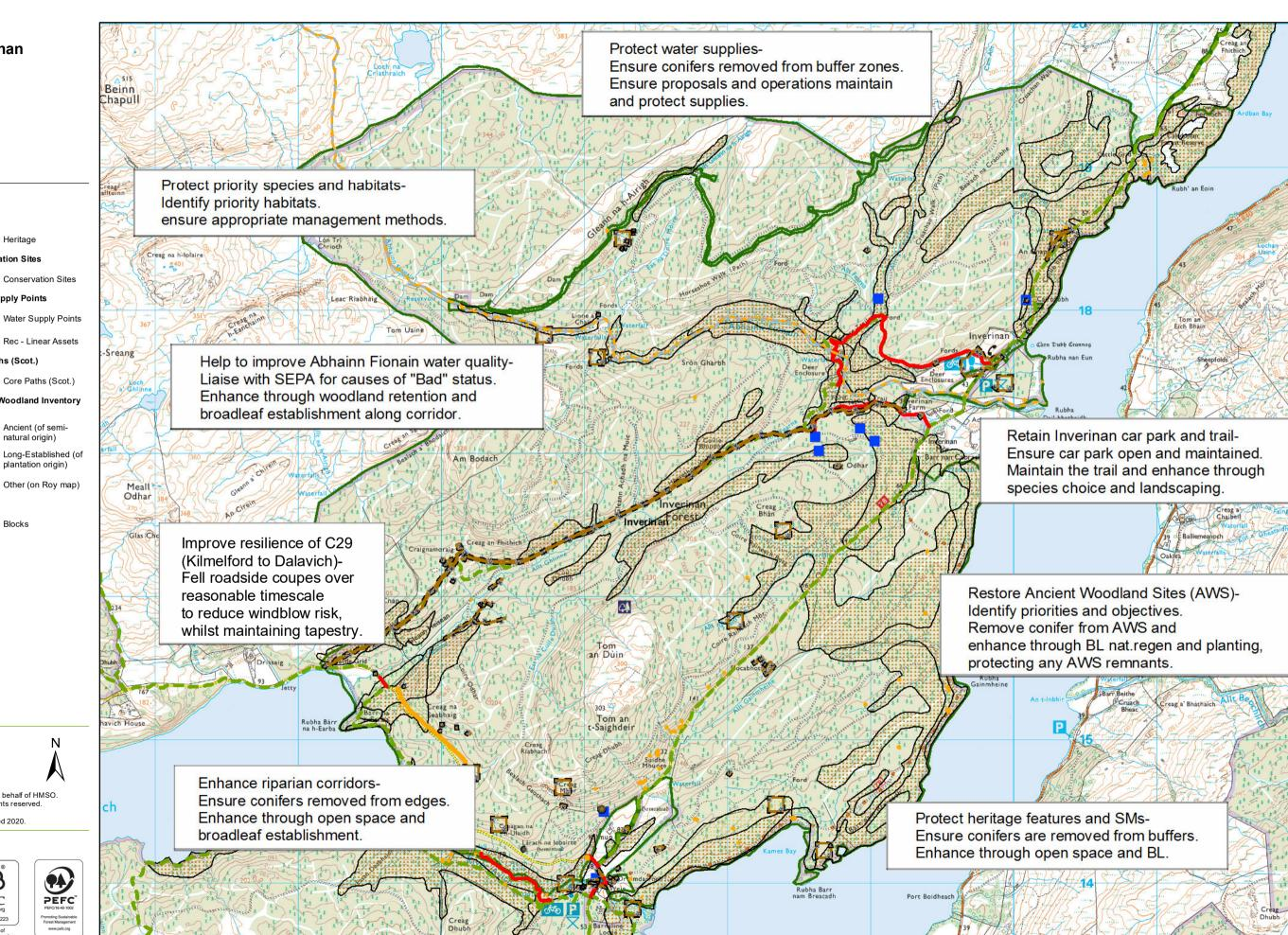


Reproduced by permission of Ordnance Survey on behalf of HMSO. © Crown copyright and database right 2020. All rights reserved. Ordnance Survey Licence number 100024925. © Getmapping Plc and Bluesky International Limited 2020.

Scotland's national forests and land are responsibly managed to the **UK Woodland** Assurance Standard.







Map 3c Concept- Loch Avich

Author: Jeni West

Scale @ A3: 1:25,000

Date: 04/03/2020

Legend

Areas of Great Landscape

Value (Scot.) Areas of Great

Landscape Value

Public Water Catchment Areas (Scot.)

Borehole

River Waterbodies (Scot.)

Overall status -High

Overall status -Good Overall status -

Overall status -Poo

Overall status -Bad

Overall status -

Maximum ecological

Overall status -Good ecological potential

Overall status -Moderate ecological

Overall status -Poor ecological potential

Overall status -Bad ecological potential

Scheduled Monuments



Heritage

Conservation Sites

Conservation Sites

Water Supply Points

Water Supply Points

Visitor Zones (Scot.) Interactive zone

Buffer around trail

Passive zone - Key views / backdrop from

Welcome zone - Key arrival or destination

Core Paths (Scot.)

Ancient (of seminatural origin)

Long-Established (of

Forest Roads

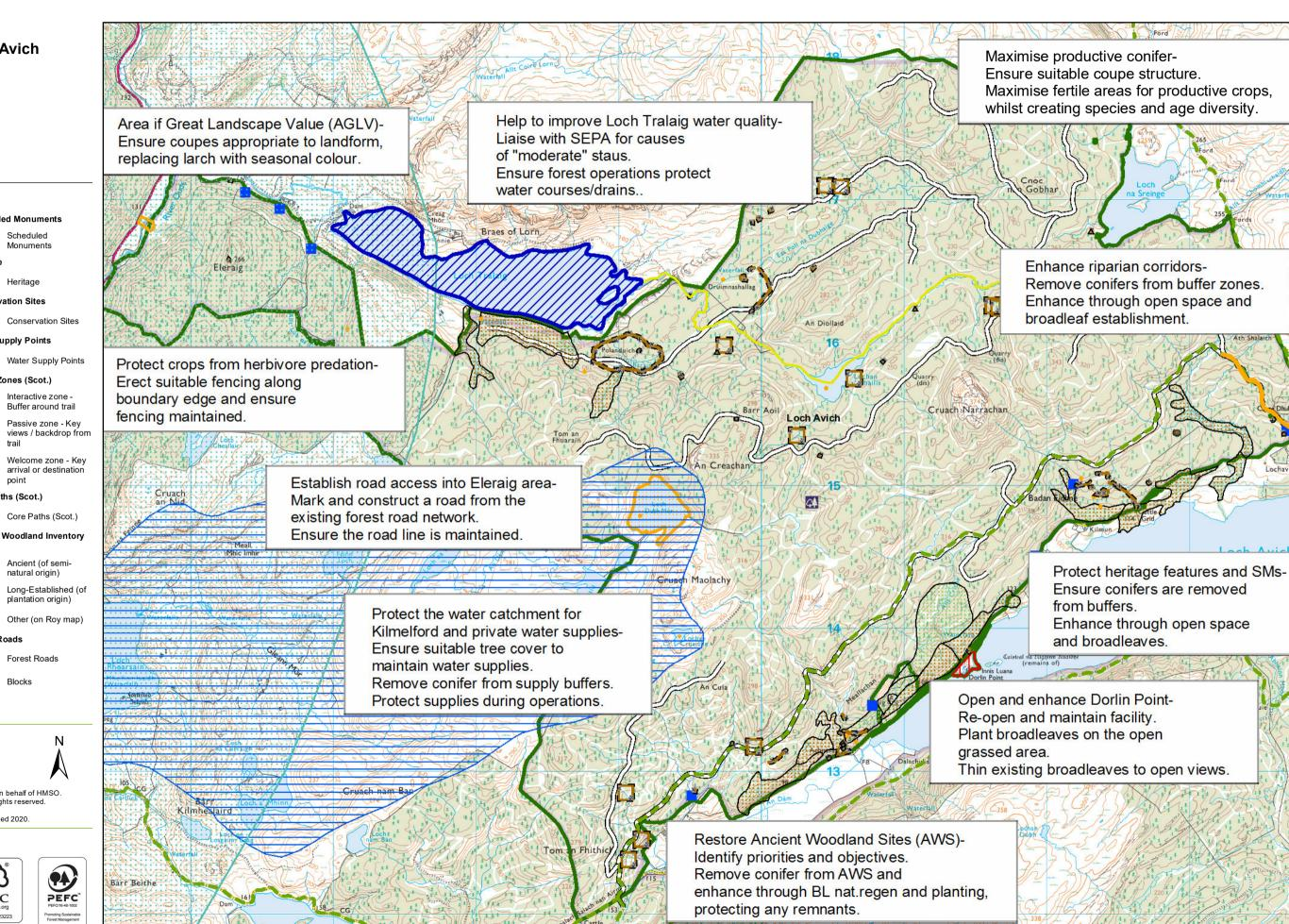
Blocks

Reproduced by permission of Ordnance Survey on behalf of HMSO.
© Crown copyright and database right 2020. All rights reserved. Ordnance Survey Licence number 100024925. © Getmapping Plc and Bluesky International Limited 2020.

Scotland's national forests and land are responsibly managed to the **UK Woodland** Assurance Standard.







Barr Liath

Map 3d Concept-Inverliever

Author: Jeni West

Scale @ A3: 1:40,000

Date: 04/03/2020

Legend

Public Water Catchment Areas (Scot.)

Scheduled Monuments

Scheduled

Heritage

Conservation Sites

Water Supply Points

Water Supply Points

Rec - Linear Assets

Core Paths (Scot.)

Ancient Woodland Inventory

Ancient (of semi-

Long-Established (of plantation origin)

Other (on Roy map)

Blocks



Reproduced by permission of Ordnance Survey on behalf of HMSO. © Crown copyright and database right 2020. All rights reserved. Ordnance Survey Licence number 100024925. © Getmapping Plc and Bluesky International Limited 2020.

Scotland's national forests and land are responsibly managed to the **UK Woodland** Assurance Standard.





