

Coilltearachd agus Fearann Alba




Loch Katrine:Land Management Plan M1 Location and Context Map

Author: James Hand


Scale @ A0: 1:50,000

Date: 29/09/2023

Legend



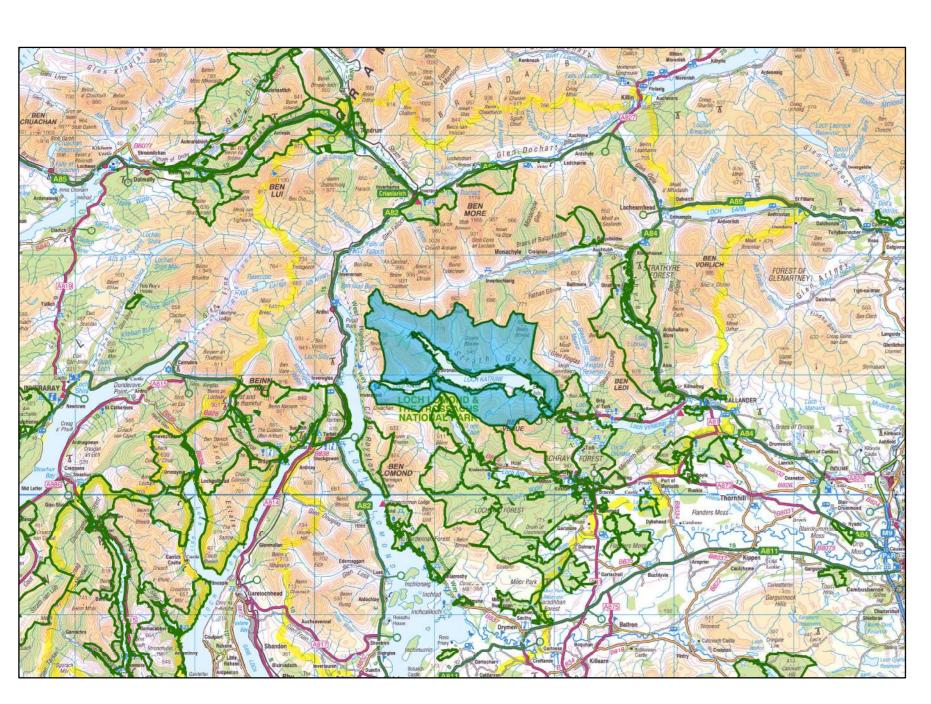
Land Management Plan: Loch Katrine



Loch Lomond & Trossachs
National Park boundary



Cowal & Trossachs Forest Blocks (FLS Central Region)





Reproduced by permission of Ordnance Survey on behalf of HMSO. © Crown copyright and database right [2023]. All rights reserved. Ordnance Survey Licence number [100021242].

© Getmapping Plc and Bluesky International Limited 2023.

Scotland's National Forest Estate is responsibly managed to the UK Woodland Assurance Standard.





