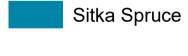
Map 8a Current Woodland Composition Fort Augustus LMP Area Watercourses Management Coupe boundaries Ancient Semi-Natural Woodland (ASNW) Long-Established (of plantation origin) Caledonian Pinewood Inventory Caledonian Pinewood Cal Pinewood Regeneration Zone Cal Pinewood Buffer Zone

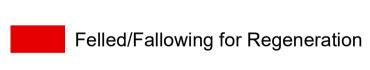
Woodland - by dominant component species Birch Oak Native Mixed/Other Broadleaves Other/Mixed Broadleaves Other/Mixed Conifers Douglas Fir











00.22**5**.45 0.9 1.35 1.8

Scale @ A3: 1:24,000

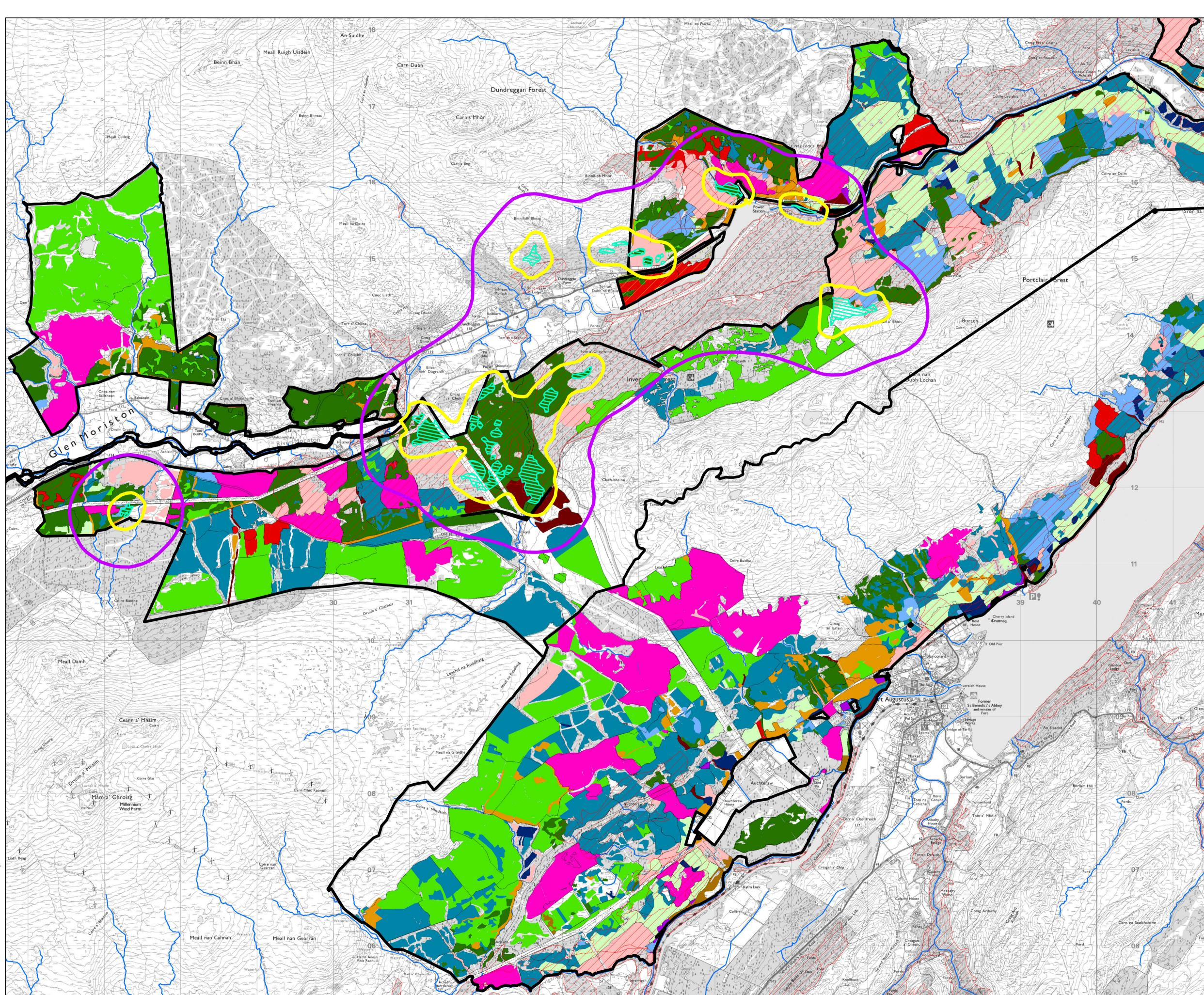
Date: 08/11/2024

Reproduced by permission of Ordnance Survey on behalf of HMSO. © Crown copyright and database right [2024]. All rights reserved. Ordnance Survey Licence number [100021242]. © Getmapping Plc and Bluesky International Limited 2024.

Scotland's National Forest Estate is responsibly managed to the UK Woodland Assurance Standard.







Map 8b Current Woodland Composition Fort Augustus LMP Area Watercourses Management Coupe boundaries Ancient Semi-Natural Woodland (ASNW) Long-Established (of plantation origin) **Caledonian Pinewood Inventory** Caledonian Pinewood Cal Pinewood Regeneration Zone Cal Pinewood Buffer Zone Woodland - by dominant component species Birch Native Mixed/Other Broadleaves Other/Mixed Broadleaves Other/Mixed Conifers Douglas Fir Lodgepole Pine Norway Spruce Sitka Spruce Felled/Fallowing for Restocking Felled/Fallowing for Regeneration 00.22**6**.45 0.9 1.35 1.8

Scale @ A3: 1:24,000

Date: 23/08/2024

Reproduced by permission of Ordnance Survey on behalf of HMSO. © Crown copyright and database right [2024]. All rights reserved. Ordnance Survey Licence number [100021242]. © Getmapping Plc and Bluesky International Limited 2024.

Scotland's National Forest Estate is responsibly managed to the **UK Woodland** Assurance Standard.





