


Loch Katrine:Land Management Plan **Location Map**

Author: James Hand

Scale @ A0: 1:50,000

Date: 01/02/2023

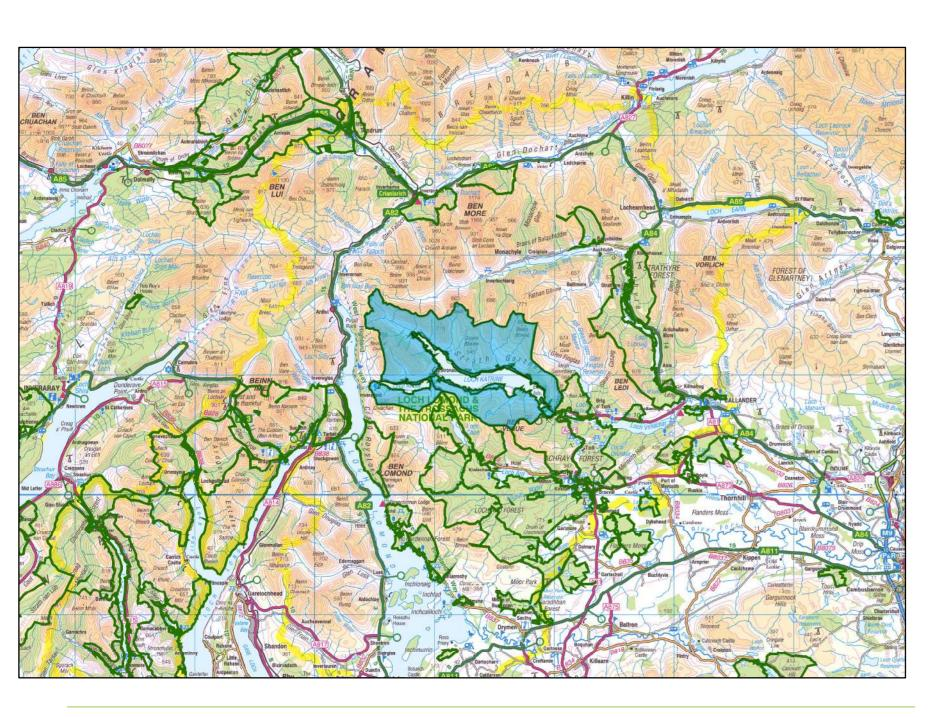
Legend



Land Management Plan: Loch Katrine Loch Lomond & Trossachs National Park boundary



Cowal & Trossachs Forest Blocks (FLS Central Region)





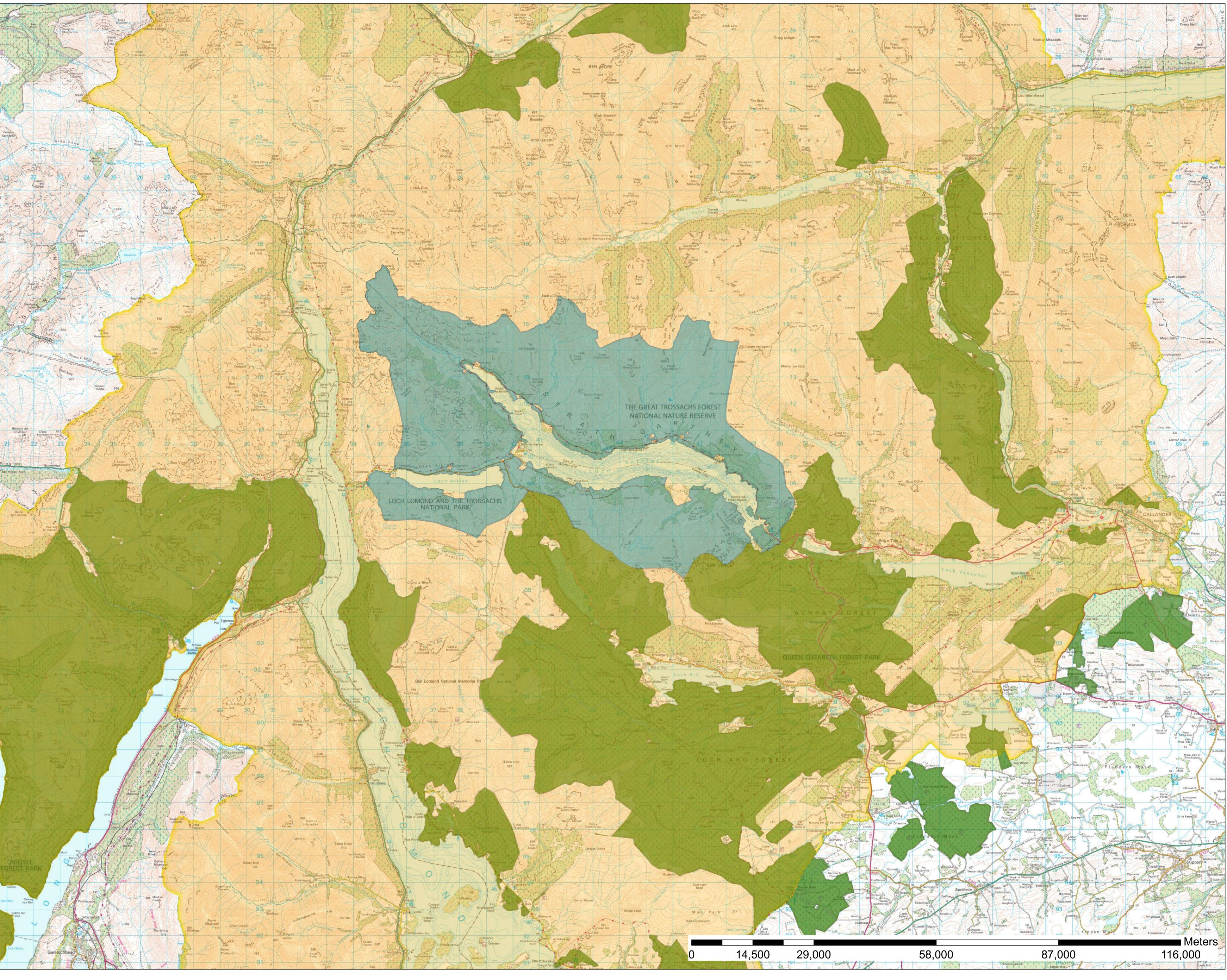
Reproduced by permission of Ordnance Survey on behalf of HMSO. © Crown copyright and database right [2023]. All rights reserved. Ordnance Survey Licence number [100021242].

© Getmapping Plc and Bluesky International Limited 2023.

Scotland's National Forest Estate is responsibly managed to the UK Woodland Assurance Standard.







Coilltearachd agus Fearann Alba





Loch Katrine: Land Management Plan Zones map

Author: James Hand

Scale @ A3: 1:50,000

Date: 28/06/2022

Legend





Reproduced by permission of Ordnance Survey on behalf of HMSO. © Crown copyright and database right [2022], All rights reserved. Ordnance Survey Licence number [100021242]. © Getmapping PIc and Bluesky International Limited 2022.





Ν

