

Legend

Lesmahagow Forest Block

**LESMAHAGOW FOREST** 

**Concepts** 

**MAP 7A - BROCKETSBRAE** 

Land Management Plan 2023-33

Scottish **Forestry** Coilltearachd na h-Alba

### LAND MANAGEMENT PLAN

Map relevant to: Lesmahagow

032/23/02 Ref. No:

Мар: 7A Brocketsbrae Concepts

Owner/Lessee

Signature

10/05/2023

Scotland's National Forest Estate is responsibly managed to the UK Woodland

100 200 300 400 500 m

Reproduced by permission of Ordnance Survey on behalf of HMSO. © Crown copyright and database right 2021. All rights reserved. Ordnance Survey Licence Number 100024925.







Aerial image courtesy of Bing™ Maps

© Microsoft® Corporation © 2016 Digital Globe © CNES (2018) Distribution Airbus



# Scottish Forestry Coilltearachd na h-Alba

LAND MANAGEMENT PLAN

032/23/02

### **LESMAHAGOW FOREST** Land Management Plan 2022-31

### **MAP 7B - LESMAHAGOW** Concepts

Scale @ A3: 1:12,500



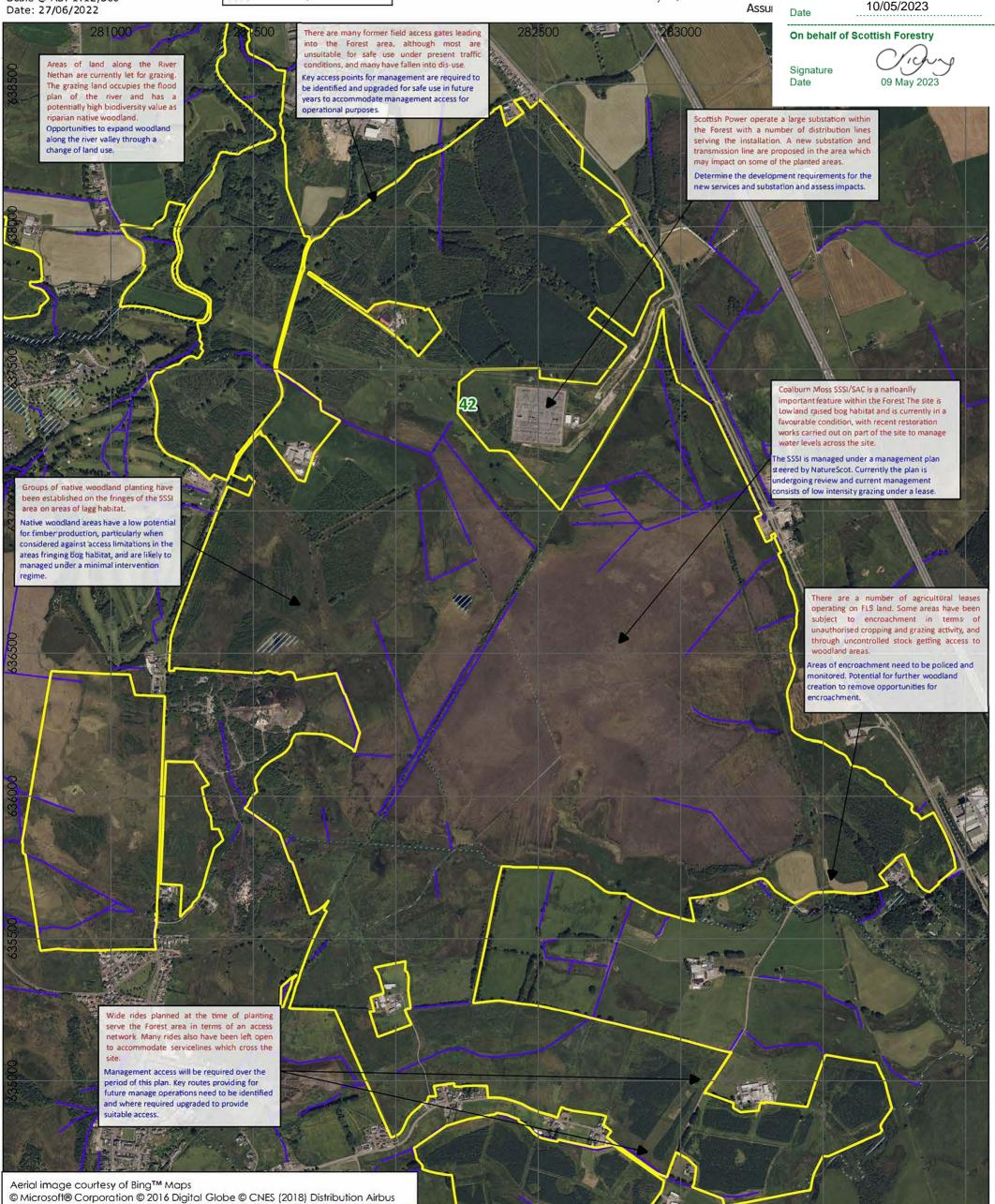
Scotle Fores respo to the

Reprodu © Crowr Ordnanc

Ref. No:

Мар: 7B Lesmahagow Concepts Owner/Lessee Signature 10/05/2023

Map relevant to: Lesmahagow





© Microsoft® Corporation © 2016 Digital Globe © CNES (2018) Distribution Airbus




Coilltearachd 100 200 300 400 500 m



### **LESMAHAGOW FOREST** Land Management Plan 2022-31

**MAP 7C - AUCHLOCHAN Concepts** 



# LAND MANAGEMENT PLAN

Map relevant to: Lesmahagow Ref. No: 032/23/02

7C Auchlochan Concepts Мар:

oduced by permission of Ordnance Survey on behalf of HMSO. own copyright and database right 2021. All rights reserved. ance Survey Licence Number 100024925.

otland's National rest Estate is









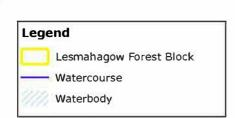
© Microsoft® Corporation © 2016 Digital Globe © CNES (2018) Distribution Airbus

# Scottish **Forestry** na h-Alba

### **LESMAHAGOW FOREST** Land Management Plan 2022-31

**MAP 7D - BRAEHEAD** Concepts

Scale @ A3: 1:12,500 Date: 27/06/2022





## LAND MANAGEMENT PLAN Map relevant to: Lesmahagow Ref. No: 032/23/02 7D Braehead Concepts Мар: Owner/Lessee Signature





