

## **Damside Current Land Use**


Author: U321816

Scale @ A3: 1:15,000

Date: 01/02/2021

## Legend

Damside Acquisition **OS Open Rivers** Watercourse Track Paved road Forest road Sub compartments Current Broadleaves Conifer Mixed regeneration Open - access Open - agricultural Open - un-remediated Open - peat Open - remediated Open - requires ground prep Water produced by permission of Ordnance Survey on behalf of HMSO.

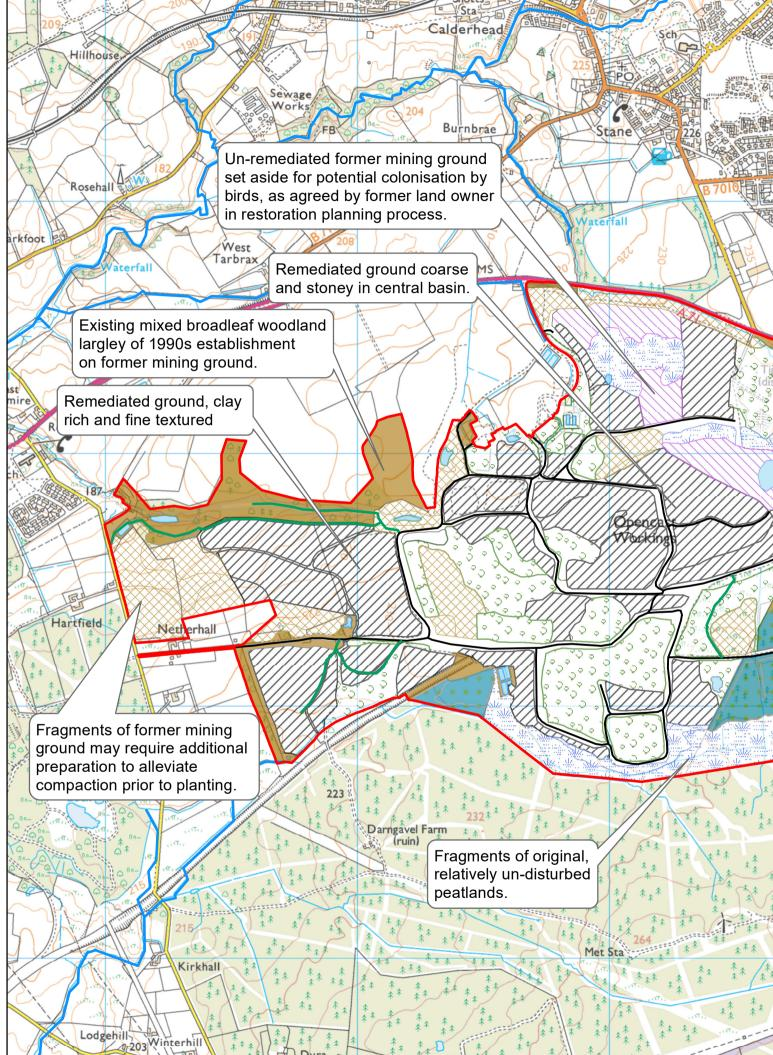


Scotland's National Forest Estate is responsibly managed to the UK Woodland Assurance Standard.

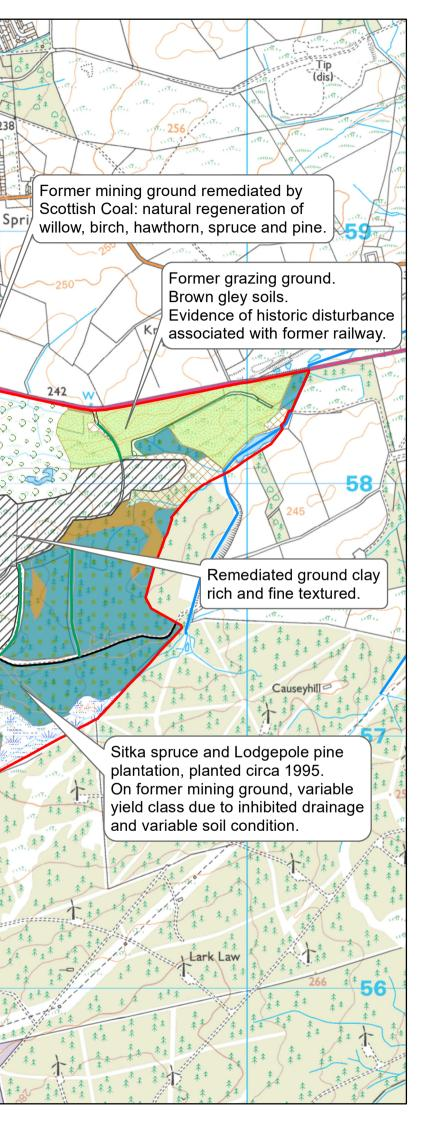




Mountpleasant



Dura



238

200

278

Works