
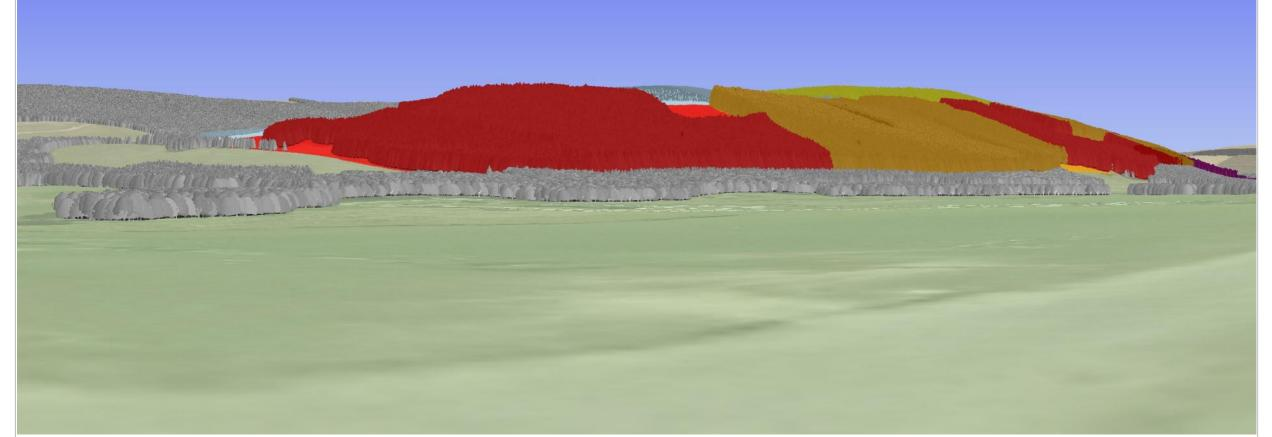


Reproduced by permission of Ordnance Survey on behalf of HMSO. © Crown copyright and database right [2021]. All rights reserved. Ordnance Survey Licence number [100024925]

Copyright Getmapping plc





Viewpoint 1 Gamescleuch

 \bigvee ieW B709 looking South-East

Grid Ref: NT 297 166
Date: 04.03.22

Visualisation of Felling proposals

Felling proposals
Visualisation year
2021

Felling Phases have a rolling 5 year period and for visualisations start on the date shown above

Felled or fell year requires review

Phase 1: < 5 years

2022

Phase 2: between 5 and 9 years

Phase 3: between 10 and 14 years

Phase 4: between 15 and 19 years

Phase 5: between 20 and 24 years

Phase 6: between 25 and 29 years

Phase 7: 30 years and greater

Low Impact Silviculture

Minimum Intervention

Natural Reserve

Long Term Retention

Other/Open land

Other/Open land

Neighbouring woodland

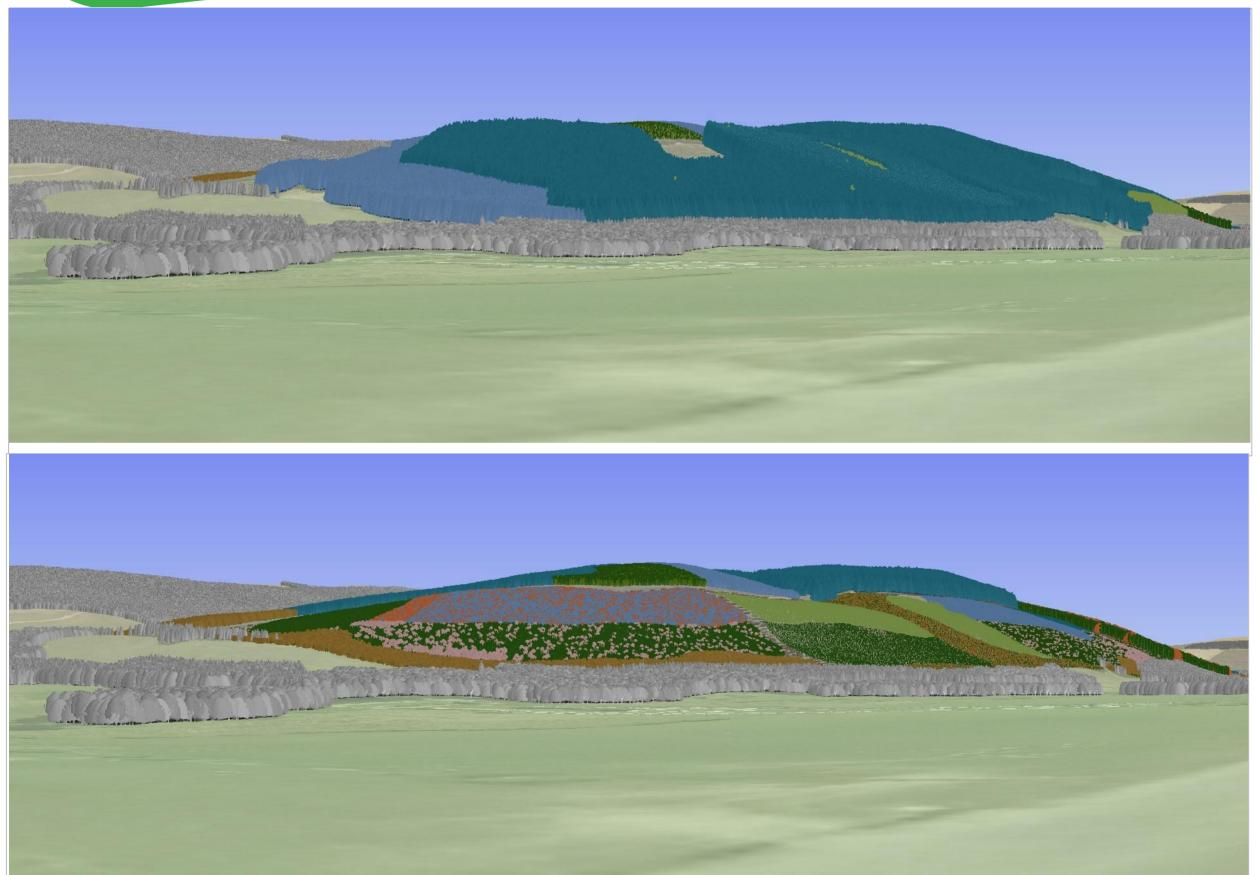






Reproduced by permission of Ordnance Survey on behalf of HMSO.
© Crown copyright and database right [2021]. All rights reserved.
Ordnance Survey Licence number [100024925]

Copyright Getmapping plc



Viewpoint 1 Gamescleuch

View B709 looking South-East

Grid Ref: NT 297 166 Date: 04.03.22

Visualisation of Future Habitat and Species









Reproduced by permission of Ordnance Survey on behalf of HMSO.
© Crown copyright and database right [2021]. All rights reserved.
Ordnance Survey Licence number [100024925]

Copyright Getmapping plc





Viewpoint 1 Gamescleuch

View B709 looking South-East

Grid Ref: NT 297 166 Date: 04.03.22

Visualisation of Future Habitat and Species






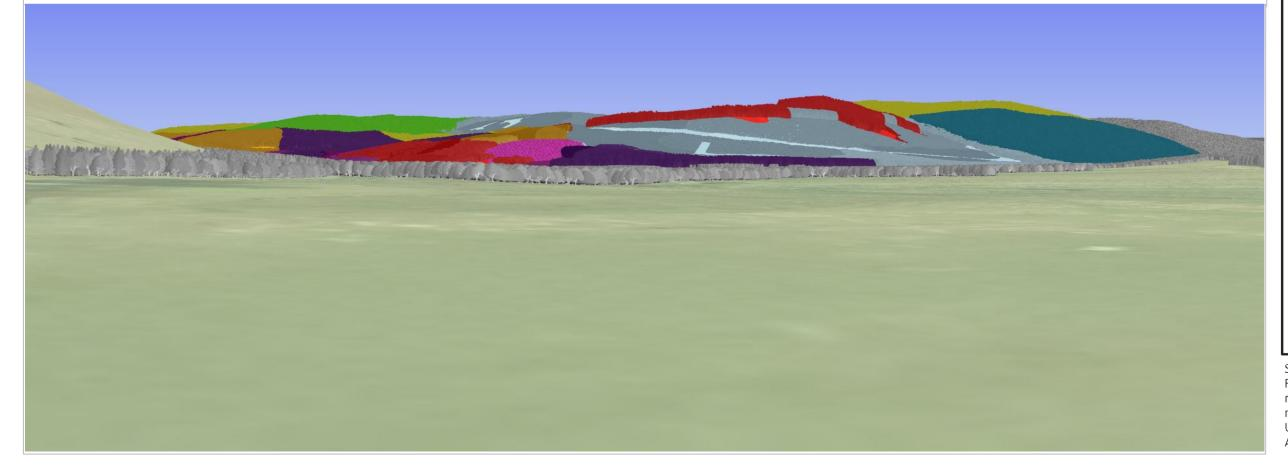




Reproduced by permission of Ordnance Survey on behalf of HMSO. © Crown copyright and database right [2021]. All rights reserved. Ordnance Survey Licence number [100024925]

Copyright Getmapping plc





Viewpoint 2 Gamescleuch

 $\forall i \in W$ Ettrick looking North-East

Grid Ref: NT 266 145 Date: 04.03.22

Visualisation of Felling proposals

Visualisation year

2021

2022

Felling Phases have a rolling 5 year period and for visualisations start on the date shown above

Felled or fell year requires review

Phase 1: < 5 years

Phase 2: between 5 and 9 years

Phase 3: between 10 and 14 years

Phase 4: between 15 and 19 years

Phase 5: between 20 and 24 years

Phase 6: between 25 and 29 years

Phase 7: 30 years and greater

Low Impact Silviculture

Minimum Intervention

Natural Reserve

Long Term Retention

Other/Open land

Neighbouring woodland








Reproduced by permission of Ordnance Survey on behalf of HMSO. © Crown copyright and database right [2021]. All rights reserved. Ordnance Survey Licence number [100024925]

Copyright Getmapping plc





Viewpoint 2 Gamescleuch

View Ettrick looking North-East

Grid Ref: NT 266 145
Date: 04.03.22

Visualisation of Future Habitat and Species









Reproduced by permission of Ordnance Survey on behalf of HMSO. © Crown copyright and database right [2021]. All rights reserved.
Ordnance Survey Licence number [100024925]

Copyright Getmapping plc

Viewpoint 2 Gamescleuch

View Ettrick looking North East

Grid Ref: NT 266 143 Date: 04.02.22

Visualisation of Future Habitat and Species



responsibly managed to the UK Woodland Assurance Standard



PEFC*
PEFC/16-40-1002

