

Glentress, Cardrona and Cademuir **Land Management Plan** Map 9 Soils

Scale @ A3: 1:35,000

Date: 31/03/2021

Author: John Ogilvie

0.275 0.55 1.65 Reproduced by permission of Ordnance Survey on behalf of HMSO. © Crown copyright and database right [2021]. All rights reserved. Ordnance Survey Licence number [100021242]. © Getmapping Plc and Bluesky International Limited 2021.



Legend











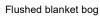


soils







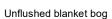






Mining spoils














 ${\bf Assurance\ Standard}.$





