

## **Blairadam Forest** land management plan (2024 - 2034)

## **Landscape Setting**

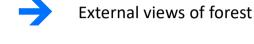
Author: Central Region Planning Team

Scale @ A1: 1:15,000 DRAFT PLAN

Date: 14/12/2023

## Legend

Blairadam Plan Boundary



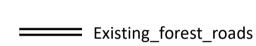
Potential to improve/retain internal viewpoint



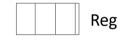
**Ordnance Survey Trig Points** 



Other recorded paths



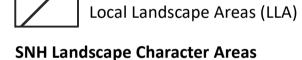
St Ninians post opencast tracks

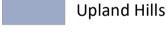


Registered Gardens & Designed Landscapes

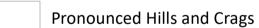


Open Water within or bordering forest





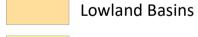
**Rugged Lowland Hills** 



Foothills - Fife



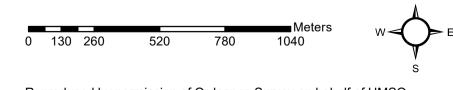
Hill Slopes



Lowland Hills and Valleys

Lowland Loch Basins - Fife





Reproduced by permission of Ordnance Survey on behalf of HMSO. © Crown copyright and database right [2023]. All rights reserved. Ordnance Survey Licence number [100021242]. © Getmapping Plc and Bluesky International Limited 2023.

Scotland's National Forest Estate is responsibly managed to the **UK Woodland** Assurance Standard.





